

Gympie

Localities

GYMPIE REGIONAL COUNCIL

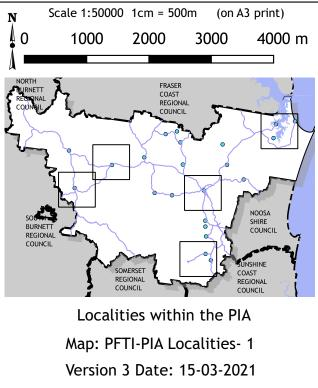
9

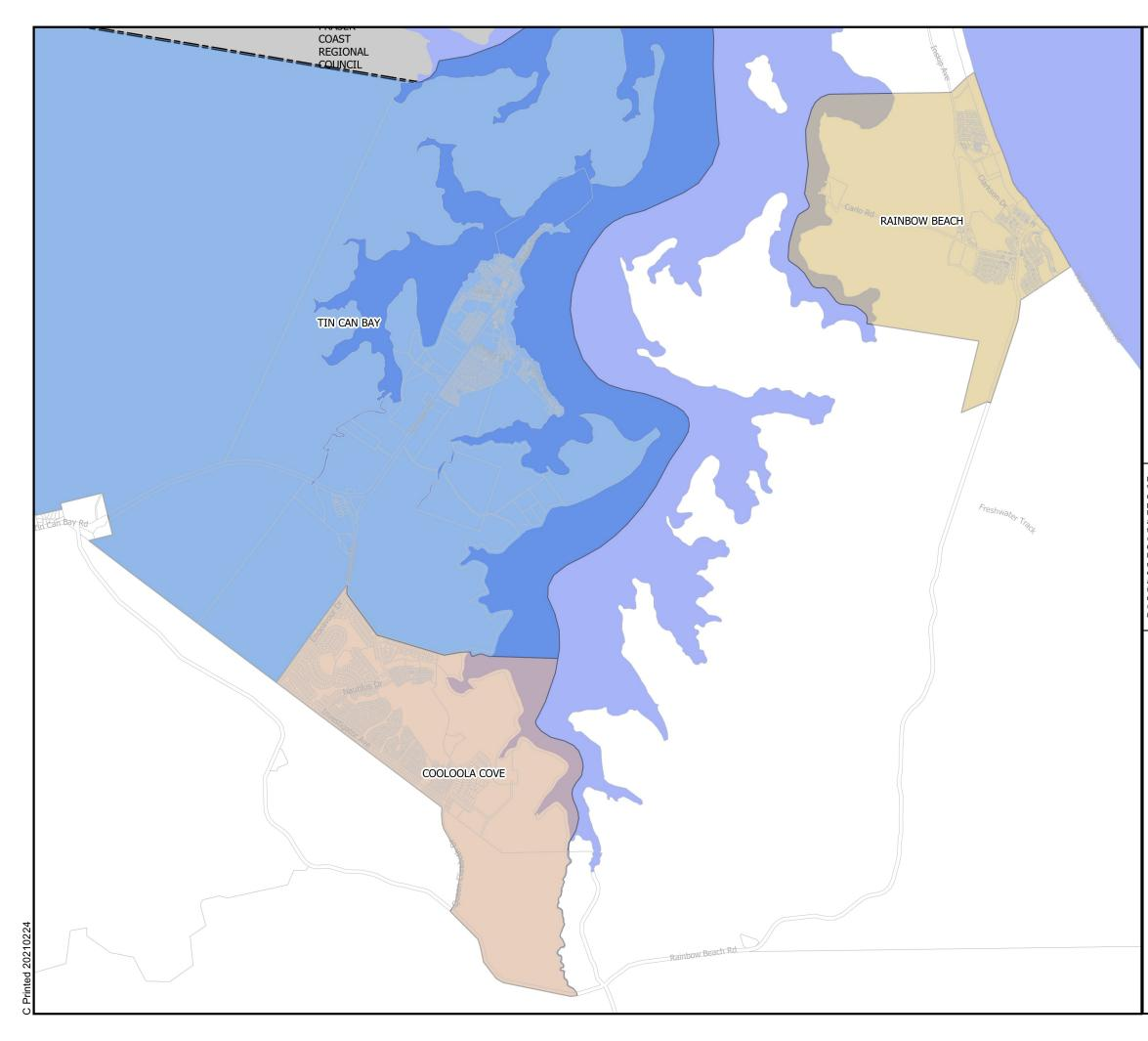


Disclaime

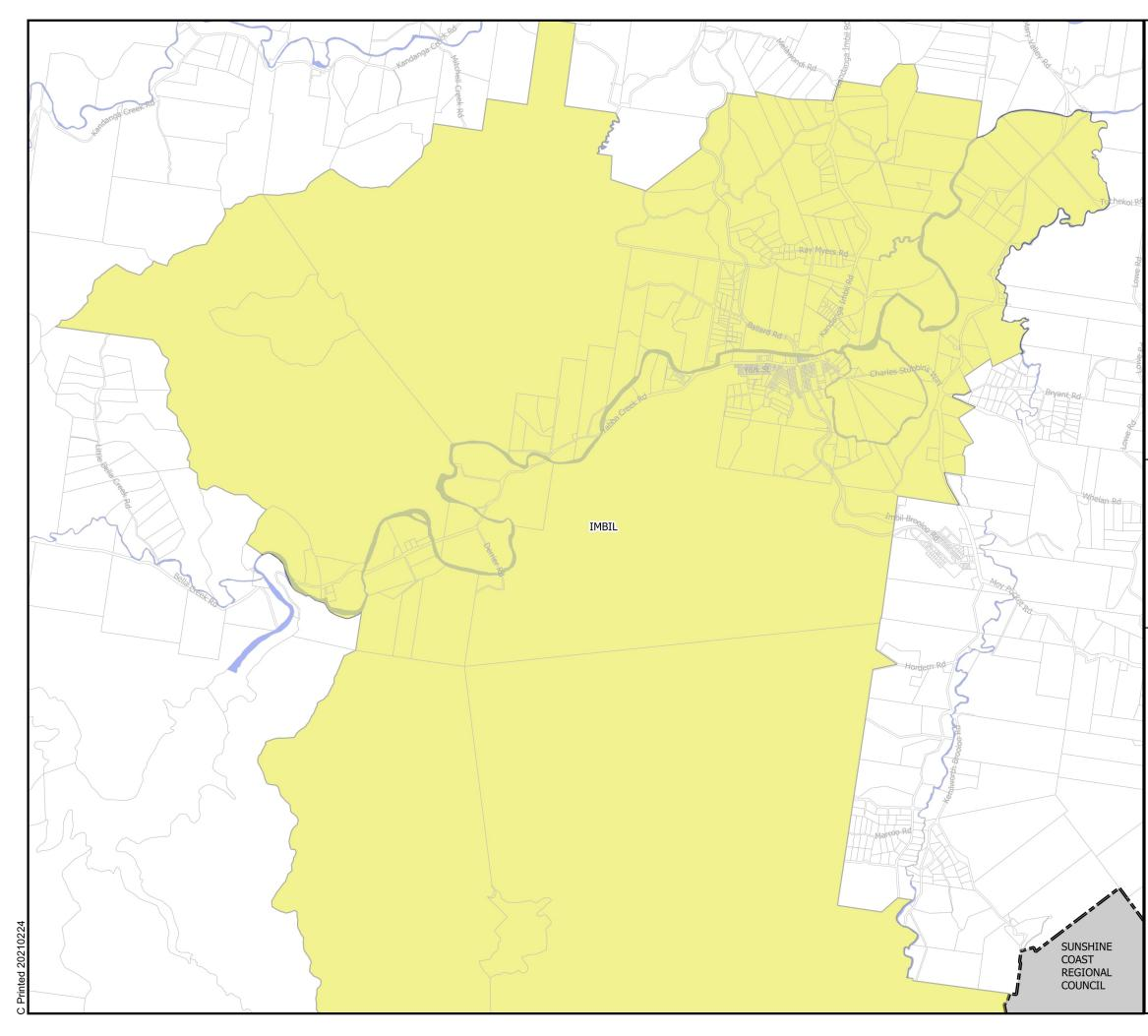
Disclaimer While every care is taken to ensure the accuracy of this map, Gympie Regional Council makes no representations or warranties about its accuracy, reliability, completeness or suitability for any particular purpose and disclaims all responsibility and all liability (including without limitation, liability in negligence) for all expenses, losses, damage (including indirect or consequential damage) and costs which might incur as a result of the data being inaccurate or incomplete in any way and for any reason. © Copyright Gympie Regional Council 2016 Cadastre Disclaimer: Despite Department of Environment and Resource Management (DERM)'s best efforts, DERM makes no representations or warranties in relation to the Information, and, to the extent permitted by law, exclude or limit all warranties relating to correctness, accuracy, reliability, completeness or currency and all liability for any direct, indirect and consequential costs, losses, damages and expenses incurred in any way (including but not limited to that arising from negligence) in connection with any use of or reliance on the Information. © The State of Queensland (Dept of Environment and Resource Management (DERM)) 2016.

" The State of Queensland (Dept of Environment and Resource Management (DERM)) 2016. Map Grid of Australia (MGA) Zone 56 Geodetic Datum of Australia (GDA) 1994





		Gympie Regional Council Plans for Trunk Infrastructure			
GYMPII REGIONA COUNCI	AL	Cooloola	a Coast		
RA	OOLOOLA COVE IINBOW BEACH N CAN BAY				
epresentations or boarticular purpose iability in negligen and costs which mi or any reason. Copyright Gympi Copyright Copyri Copyri Copyright Copyright Copyri	nt of Environment and Resc warranties in relation to t warranties relating to cor any direct, indirect and co ng but not limited to that	acy, reliability, comg vility and all liability (s, damage (including e data being inaccura burce Management (D he Information, and, rectness, accuracy, r onsequential costs, la arising from negligen nent and Resource M.	leteness or suita including withou indirect or cons- te or incomplete PERM)'s best effct to the extent p eliability, compl osses, damages a cce) in connectio anagement (DER	bility for any t limitation, equential damage) in any way and rts, DERM makes no ermitted by law, eteness or currency nd expenses incurred in with any use of or	
N Sc	ale 1:50000 1	cm = 500m	(on A3	print)	
0	1000 2	.000 3	000	4000 m	
NORTH PURNETT REDIONAL COUNCIL		FRASER COAST REGIONAL COUNCIL	33.11	NOOSA SHIRE COUNCIL	
	SOMERSI REGION/ COUNCI	AL Com	COA REGI	SHINE ST ONAL NCIL	
	REGION	AL Com	COA REGI COU	ST ONAL NCIL	
	REGION	s within t		ST ONAL NCIL	



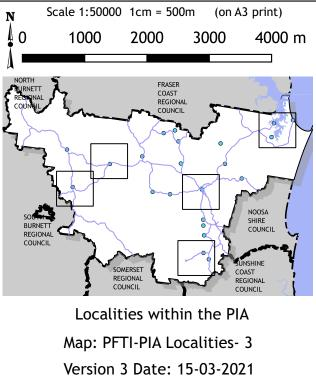


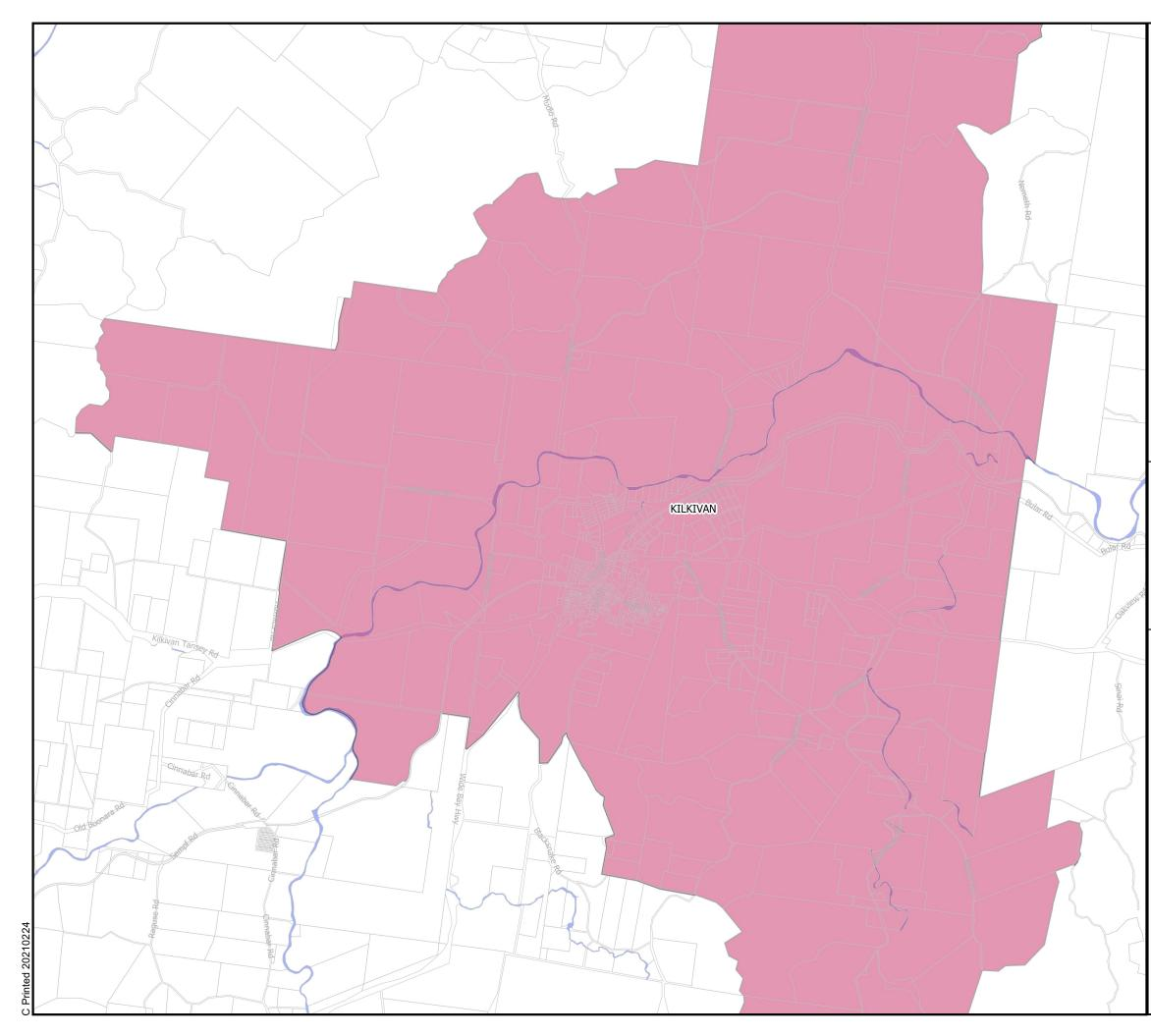
Imbil

Localities

isclaime

Disclaimer While every care is taken to ensure the accuracy of this map, Gympie Regional Council makes no representations or warranties about its accuracy, reliability, completeness or suitability for any particular purpose and disclaims all responsibility and all tiability (including without limitation, liability in negligence) for all expenses, losses, damage (including indirect or consequential damage) and costs which might incur as a result of the data being inaccurate or incomplete in any way and for any reason. © Copyright Gympie Regional Council 2016 Cadastre Disclaimer: Despite Department of Environment and Resource Management (DERM)'s best efforts, DERM makes no representations or warranties in relating to correctness, accuracy, reliability, completeness or currency and all liability for any direct, indirect and consequential costs, losses, damages and expenses incurred in any way (including but not limited to that arising from negligence) in connection with any use of or reliance on the Information. © The State of Queensland (Dept of Environment and Resource Management (DERM)) 2016. Map Grid of Australia (MGA) Zone 56 Geodetic Datum of Australia (GDA) 1994





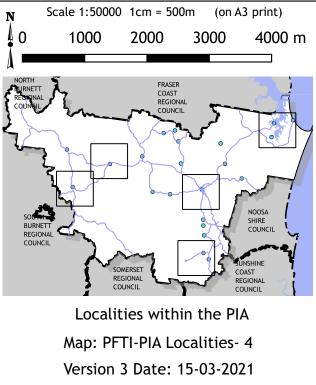


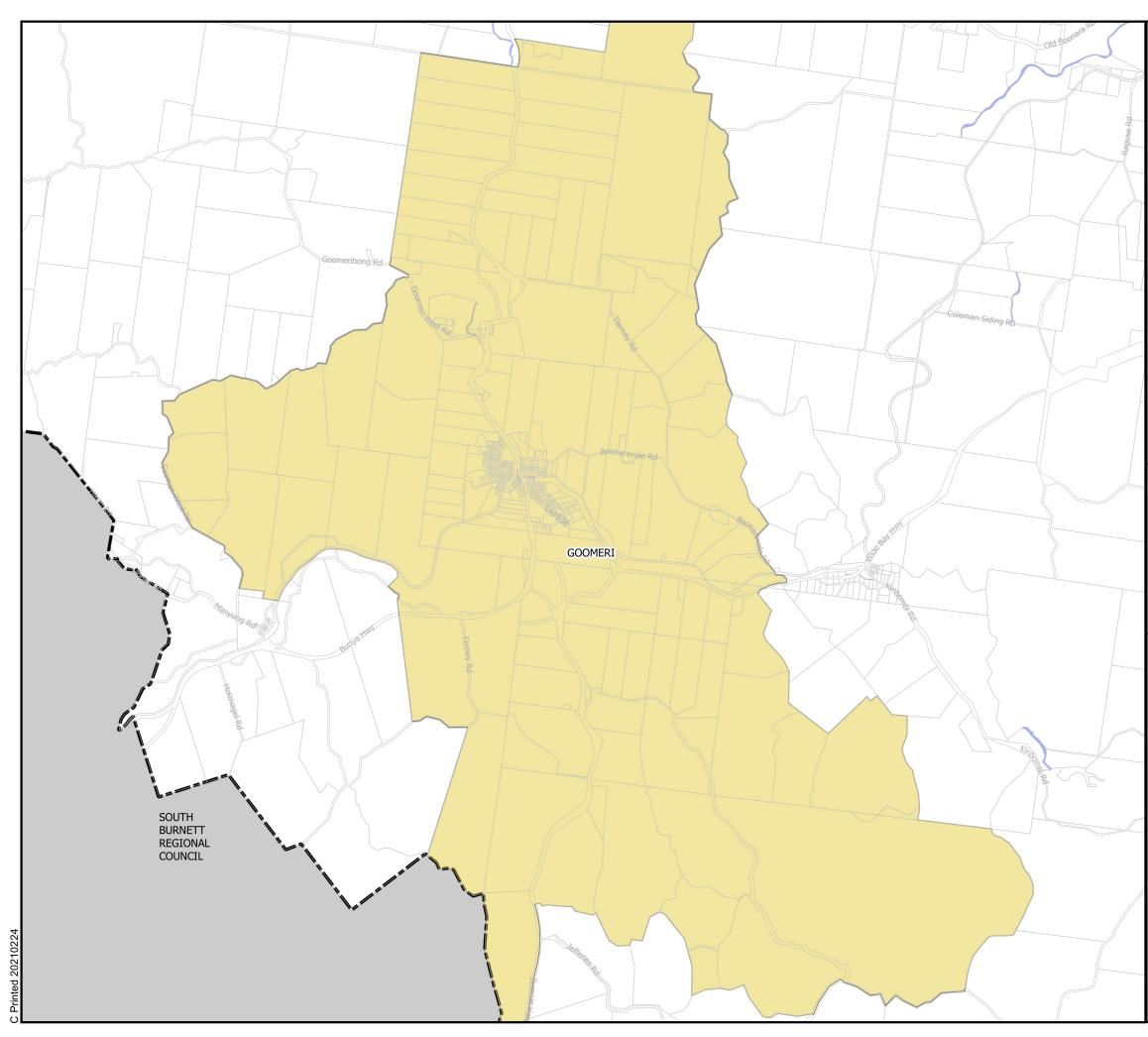
Kilkivan

Localities KILKIVAN

Disclaime

Disclaimer While every care is taken to ensure the accuracy of this map, Gympie Regional Council makes no representations or warranties about its accuracy, reliability, completeness or suitability for any particular purpose and disclaims all responsibility and all tiability (including without limitation, liability in negligence) for all expenses, losses, damage (including indirect or consequential damage) and costs which might incur as a result of the data being inaccurate or incomplete in any way and for any reason. © Copyright Gympie Regional Council 2016 Cadastre Disclaimer: Despite Department of Environment and Resource Management (DERM)'s best efforts, DERM makes no representations or warranties in relation to the Information, and, to the extent permitted by law, exclude or limit all warranties relating to correctness, accuracy, reliability, completeness or currency and all liability for any direct, indirect and consequential costs, losses, damages and expenses incurred in any way (including but not limited to that arising from negligence) in connection with any use of or reliance on the Information. © The State of Queensland (Dept of Environment and Resource Management (DERM)) 2016. Map Grid of Australia (MGA) Zone 56 Geodetic Datum of Australia (GDA) 1994





GYMPIE
REGIONAL
COUNCIL

Goomeri

Localities GOOMERI

Disclaime

Disclaimer While every care is taken to ensure the accuracy of this map, Gympie Regional Council makes no representations or warranties about its accuracy, reliability, completeness or suitability for any particular purpose and disclaims all responsibility and all tiability (including without limitation, tiability in negligence) for all expenses, losses, damage (including indirect or consequential damage) and costs which might incur as a result of the data being inaccurate or incomplete in any way and for any reason. © Copyright Gympie Regional Council 2016 Cadastre Disclaimer: Despite Department of Environment and Resource Management (DERM)'s best efforts, DERM makes no representations or warranties in relation to the Information, and, to the extent permitted by law, exclude or timit all warranties relating to correctness, accuracy, reliability, completeness or currency and all liability for any direct, indirect and consequential costs, losses, damages and expenses incurred in any way (including but not limited to that arising from negligence) in connection with any use of or reliance on the Information. © The State of Queensland (Dept of Environment and Resource Management (DERM)) 2016. Map Grid of Australia (MGA) Zone 56 Geodetic Datum of Australia (GDA) 1994

